ASX ANNOUNCEMENT

17 AUGUST 2021 ASX:MKG



BEST EVER GRADE IN CONTINUED DRILLING SUCCESS AT TCHAGA

HIGHLIGHTS

- Highest grade ever intersected at Tchaga Prospect of 1m at 174.60g/t Au within an interval of 10m at 18.98g/t Au in near surface oxide
- High-grade intercept confirms continuity of mineralisation between oxide and fresh rock, following up on previous intercept in fresh rock of 9m at 22.73g/t Au from 32m in NARC184¹
- Select latest drill results received from Tchaga include:
 - o NARC486: **10m at 18.98g/t Au** from 7m; including
 - o 3m at 61.80g/t Au from 13m; including
 - 1m at 174.60g/t Au from 14m
 - NARC507: 29m at 1.44g/t Au from 62m; including
 - o **5m at 3.16g/t Au** from 68m
 - NARC508: 6m at 1.28g/t Au from 11m; and
 - o 10m at 2.13g/t Au from119m
- Several holes had multiple multi-metre intersects >1g/t Au (refer to Appendix 1)
- Wide zones of gold mineralisation intersected over more than 300m across strike on Lodes 2 and 3 positively impacting the size of the upcoming Maiden Mineral Resource Estimate
- All holes intersected significant mineralisation indicating widespread gold mineralisation at Tchaga
- Mako is currently drilling on the Gogbala Prospect targeting similar style lodes to the Tchaga deposit

Mako's Managing Director, Peter Ledwidge commented:

"The Tchaga Prospect has delivered the highest single-metre assay of 1m at 174.60g/t Au within a broader high-grade mineralised zone in oxide, which confirms the continuity of mineralisation between the oxide zone and fresh rock. Drilling has confirmed mineralisation in stacked repeating zones over widths greater than 300 metres across in Lodes 2 and 3. We are very excited to see these multiple wide mineralised zones with high-grade cores as this indicates modest stripping ratios in a potential open pit mining scenario. Our confidence in the Napié Project increases each time we receive assay results, and we anticipate more assays from our diamond drilling at Tchaga shortly."

¹ Refer to ASX announcement dated 17 November 2020



Mako Gold Ltd



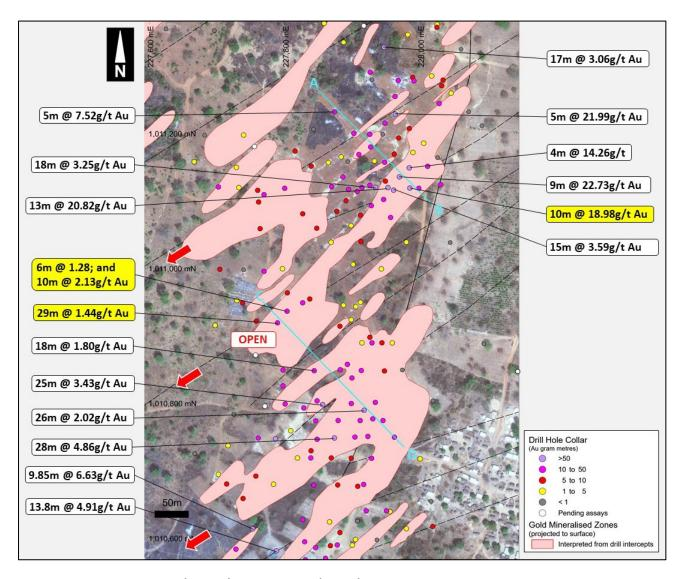


Figure 1: Select new (yellow) and previous (white) gold intercepts on Lodes 2 and 3 at Tchaga (see location of enlarged area on Figure 4)

Mako Gold Limited ("Mako" or "the Company"; ASX:MKG) is pleased to advise that it has received assay results for further reverse circulation (RC) drill holes from the ongoing drilling program at the Tchaga Prospect at the Company's flagship Napié Project in Côte d'Ivoire.

Drill results including the highest ever single-metre assay are reported for Lodes 2 and 3 of the Tchaga Prospect, where the Company continues to grow the footprint of the mineralised zone. The current drill results have increased the width of Lodes 2 and 3 to more than 300m (Figure 3).

All twenty-one drill holes from this announcement reported significant gold mineralisation which indicates widespread gold mineralisation at Tchaga.

Significant potential exists to further extend the mineralised footprint at Tchaga with large portions of the +40ppb soil geochemical anomaly yet to be drill tested. In addition, there is significant potential to extend mineralisation by drilling the strike extension of the lodes towards the southwest and further lodes to the north and to the south (Figure 4).





Gold mineralisation at Tchaga occurs in northwest-dipping stacked lenses that repeat along the Napié Shear Zone. **Mineralisation discovered to date is shallow** (less than 200m from the surface) and **remains open** along strike and at depth.

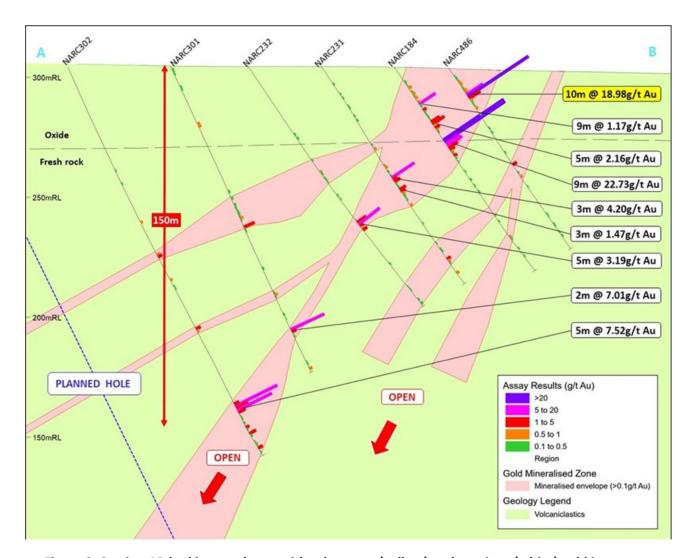


Figure 2: Section AB looking northeast with select new (yellow) and previous (white) gold intercepts

Intervals above 0.5g/t Au cut-off (unless otherwise noted) are reported in Appendix 1. A map of the Tchaga drill hole locations is shown in Appendix 2.

Select significant results from previous drilling at Tchaga are shown below. A few of these results are shown in Figures 1 to 4 alongside select new results¹:

41m at 4.51g/t Au from 17m in NARC216

¹ Refer to ASX announcements dated 9 July 2018, 13 March 2019, 3 December 2019, 5 March 2020, 15 July 2020, 11 August 2020, 17 November 2020, 15 March 2021, 28 April 2021, 26 May 2021, and 4 June 2021





- o **32m at 7.1g/t Au** from 13m in NARC184
- o 13m at 20.82g/t Au from 32m in NARC145
- o 9m at 22.73g/t Au from 36m in NARC184
- o **36m at 3.09g/t Au** from 43m in NARC107
- o **28m at 4.86g/t Au** from 83m in NARC057
- o 26m at 4.34g/t au from surface in NARC214
- o **25m at 3.43g/t Au** from 53m in NARC017
- o 14m at 5.46g/t Au from surface in NARC124
- o **18m at 3.25g/t Au** from 39m in NARC080
- o 23m at 2.46g/t Au from 15m in NARC084
- o **17m at 3.06g/t Au** from 129m in NARC404DD
- o 7.7m at 11.65g/t Au from 169m in NARC058DD
- 4m at 8.24g/t Au from 70m in NARC130

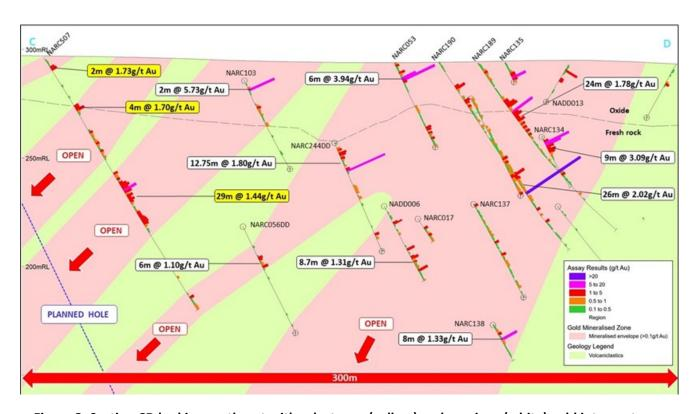


Figure 3: Section CD looking northeast with select new (yellow) and previous (white) gold intercepts – note the greater than 300m width of multiple mineralized zones



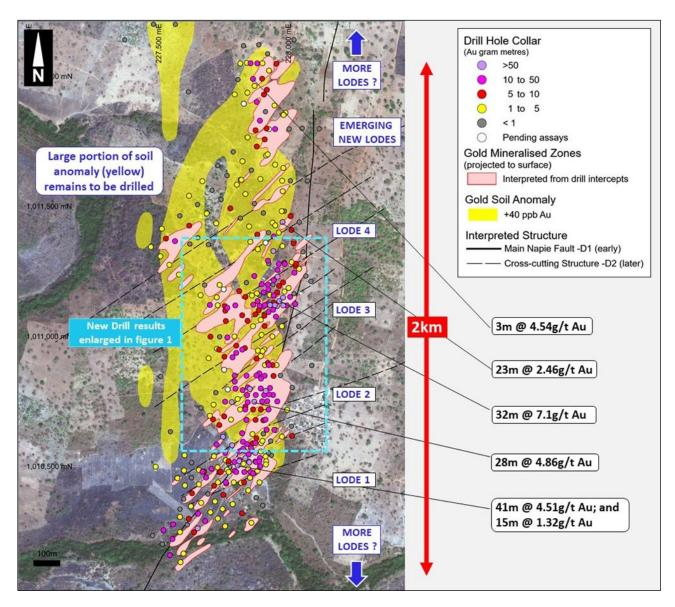


Figure 4: Tchaga Prospect - Select previous (one per lode) gold intercepts - note the abundance of purple (>50 gram metre) and pink (10-50 gram metre) drill intercepts and the +40ppb gold soil geochem anomaly in shaded yellow which highlights future drill targets to extend known mineralisation

Significance of Results at Tchaga

The latest results are significant for several reasons.

1) The high-grade intercepts of 10m at 18.98g/t Au confirms that high-grade mineralisation is continuous between the oxide zone and fresh rock. It is noteworthy that previous preliminary metallurgical tests conducted by Mako have shown that gold recoveries in oxide and fresh rock average over 94%1. This will have positive implications in a mining scenario since high-grade gold mineralisation is present from surface and continues at depth.

¹ Refer ASX announcement dated 25 September 2019





2) The gold mineralisation occurs in repeated stacked zones over more than 300 metres wide and continues to increase in width as drilling continues. Numerous sections at Tchaga show a broad mineralised envelope with a core of high-grade gold. This is important as the geometry and near-surface gold mineralisation indicate a possible low stripping ratio in a potential open pit mining scenario. In a recent ASX release the Company mentioned that the strike length of Tchaga had increased to 2km which adds to the potential size of our upcoming maiden Mineral Resource Estimate (MRE)¹. The increase of widths of individual lodes at Tchaga also have the potential to increase the size of the MRE.

The above points are significant features which help advance the Napié Project as Mako progresses towards and beyond our maiden MRE.

Gogbala

Mako is currently drilling on the Gogbala Prospect targeting similar style lodes to the Tchaga deposit, with the aim of **delineating multi-million-ounce deposits across the Napié Permit** along the 30km Napié Fault (Figure 5).

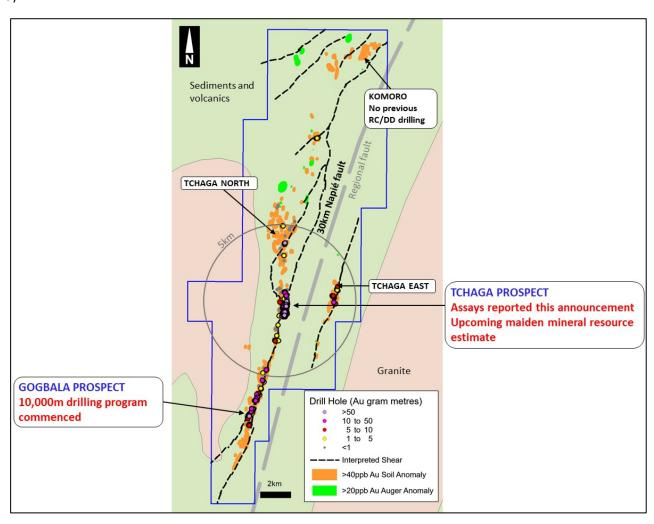


Figure 5: Napié Project – Prospect location map showing Napié Fault

¹ Refer ASX announcement dated 9 August 2021



_



This announcement has been approved by the Board of Mako Gold

For further information please contact:

Peter Ledwidge

Managing Director Ph: +61 417 197 842

Email: <u>pledwidge@makogold.com.au</u>

Paul Marshall

Company Secretary/CFO Ph: +61 433 019 836

Email: pmarshall@makogold.com.au

ABOUT MAKO GOLD

Mako Gold Limited (**ASX:MKG**) is an Australian based exploration Company focused on advancing its flagship Napié Gold Project (296km²) in Côte d'Ivoire located in the West African Birimian Greenstone Belts which hosts more than 70 +1Moz gold deposits. Senior management has a proven track record of high-grade gold discoveries in West Africa and aim to deliver significant high-grade gold discoveries.

Mako Gold entered into a farm-in and joint venture agreement on the Napié Permit with Occidental Gold SARL, a subsidiary of West African gold miner Perseus Mining Limited (ASX/TSX:PRU). Mako currently own a 51% interest in Napié and has the ability to earn up to 75% interest through the delivery of a Feasibility Study¹.

Make has recently entered into a binding agreement with Perseus Mining (ASX:PRU) to consolidate ownership from 51% to 90%.²

In addition, Mako Gold has 100% ownership of the Korhogo Gold Project comprising two permits (296km²) covering 17km of faulted greenstone/ granite contact (high-grade gold targets) located within 30km of Barrick's operating Tongon Gold Mine (4.9Moz Au) in a highly prospective greenstone belt that also hosts Montage Gold's 3.2Moz Kone gold deposit, both located in Côte d'Ivoire, as well as Endeavour's 2.7Moz Wahgnion gold mine across the border in Burkina Faso (Figure 6).

² Refer to ASX release dated 29 June 2021



¹ For details of the agreement please refer to Section 9.1 of Mako Gold's Prospectus and section 4.6 of Mako Gold's Supplementary Prospectus, lodged on the ASX on 13 April 2018.



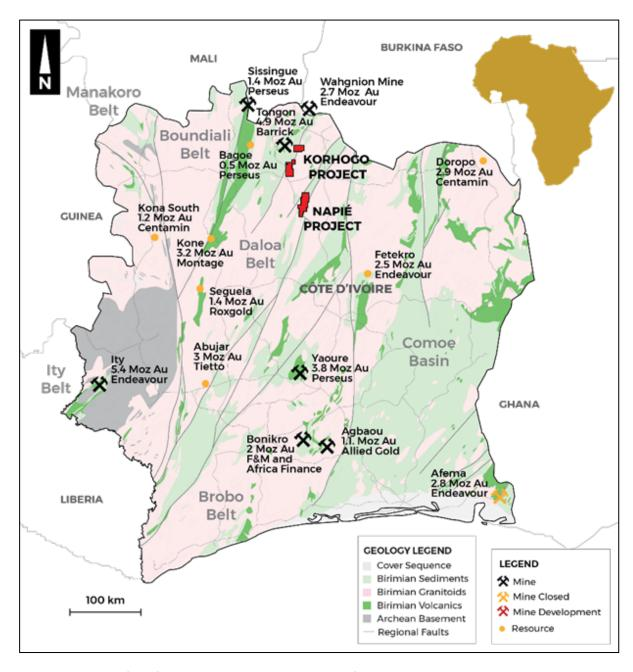


Figure 6: Côte d'Ivoire - Mako projects on simplified geology with mines and deposits



Competent Person's Statement

The information in this report that relates to Exploration Results is based on information compiled by Mrs Ann Ledwidge B.Sc.(Hon.) Geol., MBA, who is a Member of The Australian Institute of Geoscientists (AIG). Mrs Ledwidge is a full-time employee and a shareholder of the Company. Mrs Ledwidge has sufficient experience which is relevant to the style of mineralisation and type of deposit under consideration and to the activity which she is undertaking to qualify as a Competent Person as defined in the 2012 Edition of the 'Australasian Code for Reporting of Exploration Results, Mineral Resources and Ore Reserves'. Mrs Ledwidge consents to the inclusion in the report of the matters based on his information in the form and context in which it appears.

Disclaimer

This Announcement ("Announcement") is for informational purposes only and is not a prospectus, disclosure document or offer document under the Corporations Act 2001 (Cth) ("Corporations Act") or any other law. This Announcement does not constitute, and is not to be construed as, an offer to issue or sell, or a solicitation of an offer or invitation to subscribe for, buy or sell securities in Mako Gold Limited ACN 606 241 829 ("Mako"). The material in this announcement has been prepared by the Company and contains summary information about the Company's activities. The truth or accuracy of the information in this announcement cannot be warranted or guaranteed by the Company. The information in this announcement is of a general background nature and does not purport to be complete or contain all the information security holders would require to evaluate their investment in the Company. It should be read in conjunction with the Company's other periodic and continuous disclosure announcements which are available at www.makogold.com.au. Other than to the extent required by law (and only to that extent) the Company and its officers, employees and professional advisors make no reannouncement or warranty (express or implied) as to, and assume no responsibility or liability for, the contents of this announcement.

This Announcement does not purport to contain all information that recipients may require to make an informed assessment of Mako or its securities. Statements in this Announcement are made only as at the date of this Announcement unless otherwise stated and remain subject to change without notice. No reannouncement or warranty, express or implied, is made as to the fairness, accuracy or completeness of the information or opinions contained in this Announcement, or any omission from this Announcement. To the maximum extent permitted by law, Mako disclaims any responsibility to inform any recipient of this Announcement on any matter that subsequently comes to its notice which may affect the information contained in this Announcement, and undertakes no obligation to provide any additional or updated information whether as a result of new information, future events or results or otherwise.

Not financial product advice or offer

Information in this announcement, including forecast financial information, should not be considered as advice or a recommendation to investors or potential investors in relation to holding, purchasing or selling securities. Before acting on any information, you should consider the appropriateness of the information having regard to these matters, any relevant offer document and in particular, you should seek independent financial advice.





Appendix 1 – Summary of drilling results

NARC485 22794 1010543 285 103 -55 135 8 10 2 1.10 NARC486 227985 1011119 304 91 -55 135 13 13 16 3 11.898 NARC487 227475 1011344 313 130 -55 135 1104 108 4 1.14 NARC488 227546 1011275 313 120 -55 135 111 114 3 1.00 NARC488 227546 1011275 313 100 -55 135 76 84 8 0.56 NARC492 227512 1011308 313 100 -55 135 70 76 6 0 0.51² NARC493 227764 1011059 299 162 -55 135 70 76 6 0 0.51² NARC494 227702 1011121 301 127 -55 135 125 125 129 4 1.29 NARC498 227884 1011241 308 102 -55 135 125 129 122 0.57² NARC499 227666 1011158 302 153 -55 135 99 106 7 0.35² NARC499 227666 1011158 302 153 -55 135 99 106 7 0.35² NARC499 22788 1011792 307 150 -55 135 135 126 66 3 0.79 NARC500 227918 1011792 307 171 -55 135 106 108 2 0.78 NARC501 227888 1011792 307 171 -55 135 106 108 2 0.78 NARC502 227883 1011901 308 145 -55 135 135 106 108 2 0.78 NARC503 227887 1011937 307 143 -55 135 135 106 108 2 0.78 NARC504 227883 1011901 308 145 -55 135 135 106 108 2 0.78 NARC505 227847 1011937 307 143 -55 135 135 106 108 2 0.78 NARC506 227921 1011948 310 140 -55 135 53 56 3 0.62 NARC507 22789 1011948 310 140 -55 135 53 56 3 0.62 NARC507 32779 1011948 310 140 -55 135 53 56 3 0.62 NARC507 32779 1011948 310 140 -55 135 57 37 79 10 0.55² NARC507 32779 1011948 310 140 -55 135 53 56 3 0.62 NARC507 32779 1011948 310 140 -55 135 53 56 3 0.62 NARC507 32779 1011948 310 140 -55 135 53 56 3 0.62 NARC507 32779 1011948 310 140 -55 135 53 56 3 0.62 NARC507 32779 1011948 310 140 -55 135 53 56 3 0.62 NARC507 32779 1011948 310 140 -55 135 53 57 2 1.08 NARC507 32779 1011948 310 140 -55 135 57 2 145	Hole No.	East (WGS84)	North (WGS84)	RL (m)	Length (m)	Dip	Az (true)	From (m)	To (m)	Width (m)	Au (g/t)
NARC486 NARC487 NARC487 NARC488 NARC488 NARC488 NARC488 NARC488 NARC492 NARC492 NARC493 NARC493 NARC494 NARC494 NARC494 NARC494 NARC494 NARC495 NARC496 NARC496 NARC496 NARC497 NARC497 NARC497 NARC498 NARC498 NARC498 NARC499 NARC500 NARC499 NARC500 NAR	NARC485	227604	1010543	285	103	-55	135	8	10	2	1.10
NARC486 227985 1011119 304 91 -55 135 13 16 3 61.84 14 15 1 174.60 48 49 1 1.38 1.38 1.30 48 49 1 1.38 1.30 1.30 1.30 1.30 1.30 1.30 1.30 1.30								7	17	10	18.98
NARC487 227475 1011344 313 130 -55 135 104 108 4 1.14 1.38 1.00 NARC488 227546 1011275 313 120 -55 135 76 84 8 0.56 0.512 111 114 3 0.00 NARC492 227512 1011308 313 100 -55 135 76 84 8 0.56 0.512 87 90 3 0.84 1.13 125 125 129 4 1.29 125 125 125 125 125 125 125 125 125 125											
NARC497 227475 1011344 313 130 -55 135 104 108 4 1.14 NARC488 227546 1011275 313 120 -55 135 70 76 6 0.51 NARC492 227512 1011308 313 100 -55 135 70 76 6 0.51 NARC493 22764 1011059 299 162 -55 135 15 16 1 1.13 NARC494 227702 1011121 301 127 -55 135 6 9 91 22 0.57 NARC494 227702 1011121 301 127 -55 135 6 9 91 22 0.57 NARC498 227584 1011241 308 102 -55 135 73 78 5 0.56 NARC499 227666 1011158 302 153 -55 135 99 106 7 0.35 NARC499 227666 1011158 302 153 -55 135 99 106 7 0.35 NARC500 227913 1011797 307 150 -55 135 99 106 7 0.35 NARC501 227878 1011792 307 171 -55 135 106 108 2 0.78 NARC503 227798 1011930 306 140 -55 135 124 127 3 0.46 NARC504 227883 1011901 308 145 -55 135 124 127 3 0.46 NARC505 227847 1011937 307 143 -55 135 135 37 2 1.48 NARC506 227921 1011948 310 140 -55 135 161 1 1.10 NARC506 227921 1011948 310 140 -55 135 161 1 1.10 NARC506 227921 1011948 310 140 -55 135 161 1 1.10 NARC506 227921 1011948 310 140 -55 135 161 1 1.10 NARC506 227921 1011948 310 140 -55 135 161 1 1 1 1 1 1 1 1 1 1 1 1 1 1 1 1 1	NARC486	227985	1011119	304	91	-55	135				
NARC487 227475 1011344 313 130 -55 135 104 108 4 1.14 NARC488 227546 1011275 313 120 -55 135 76 84 8 0.56 NARC492 227512 1011308 313 100 -55 135 70 76 6 0.512 NARC493 227764 1011059 299 162 -55 135 15 16 1 1.13 NARC494 227702 1011121 301 127 -55 135 69 91 22 0.572 NARC499 227666 101158 302 153 -55 135 73 78 5 0.56 NARC499 227666 101158 302 153 -55 135 99 106 7 0.352 NARC499 227666 101158 302 153 -55 135 99 106 7 0.352 NARC500 227913 1011792 307 171 -55 135 166 3 0.79 NARC501 227878 1011792 307 171 -55 135 106 108 2 0.78 NARC503 227798 1011901 308 145 -55 135 124 127 3 0.462 NARC504 227883 1011901 308 145 -55 135 136 124 127 3 0.462 NARC505 227847 1011937 307 143 -55 135 35 37 2 1.08 NARC506 227921 1011948 310 140 -55 135 53 56 3 0.62 NARC506 227921 1011948 310 140 -55 135 53 56 3 0.62 NARC506 227921 1011948 310 140 -55 135 53 56 3 0.62 NARC506 227921 1011948 310 140 -55 135 53 56 3 0.62 NARC506 227921 1011948 310 140 -55 135 136 106 108 2 0.78 NARC506 227921 1011948 310 140 -55 135 53 56 3 0.62 NARC506 227921 1011948 310 140 -55 135 53 56 3 0.62 NARC506 227921 1011948 310 140 -55 135 53 56 3 0.62 NARC506 227921 1011948 310 140 -55 135 53 56 3 0.62 NARC506 227921 1011948 310 140 -55 135 53 56 3 0.62 NARC506 227921 1011948 310 140 -55 135 53 56 3 0.62 NARC506 227921 1011948 310 140 -55 135 53 56 3 0.62 NARC506 227921 1011948 310 140 -55 135 53 56 3 0.62 NARC506 227921 1011948 310 140 -55 135 53 56 3 0.62 NARC507 227921 1011948 310 140 -55 135 53 56 3 0.62 NARC508 227921 1011948 310 140 -55 135 53 56 3 0.62 NARC508 227921 1011948 310 140 -55 135 53 56 3 0.62											
NARC487 227475 1011344 313 130 -55 135 111 114 3 1.00 NARC488 227546 1011275 313 120 -55 135 76 84 8 8 0.56 NARC492 227512 1011308 313 100 -55 135 70 76 6 0 0.51² 87 90 3 0.84 NARC493 227764 1011059 299 162 -55 135 15 16 1 1.13 NARC494 227702 1011121 301 127 -55 135 69 91 22 0.57² NARC494 227702 1011121 301 127 -55 135 69 91 22 0.57² NARC499 227666 101158 302 153 -55 135 73 78 5 0.56 NARC499 227666 101158 302 153 -55 135 99 106 7 0.35² NARC500 227913 1011757 307 150 -55 135 56 33 0.79 NARC501 227878 1011792 307 171 -55 135 106 108 2 0.78 NARC503 227798 1011930 306 140 -55 135 124 127 3 0.46² NARC504 227883 1011901 308 145 -55 135 124 127 3 0.46² NARC505 227847 1011937 307 143 -55 135 35 37 2 1.08 NARC506 227921 1011948 310 140 -55 135 53 56 3 0.62 NARC506 227921 1011948 310 140 -55 135 53 56 3 0.62 NARC506 227921 1011948 310 140 -55 135 53 56 3 0.62 NARC506 227921 1011948 310 140 -55 135 53 56 3 0.62 NARC506 227921 1011948 310 140 -55 135 53 56 3 0.62 NARC506 227921 1011948 310 140 -55 135 53 56 3 0.62 NARC506 227921 1011948 310 140 -55 135 53 56 3 0.62 NARC506 227921 1011948 310 140 -55 135 53 56 3 0.62 NARC506 227921 1011948 310 140 -55 135 53 56 3 0.62											
NARC498 227546 1011275 313 120 -55 135 76 84 8 0.56 NARC492 227512 1011308 313 100 -55 135 70 76 6 0.512 NARC493 227764 1011059 299 162 -55 135 15 16 1 1.13 NARC494 227702 1011121 301 127 -55 135 69 91 22 0.572 NARC498 227584 1011241 308 102 -55 135 73 78 5 0.56 NARC499 227666 1011158 302 153 -55 135 99 106 7 0.352 NARC499 227666 1011158 302 153 -55 135 99 106 7 0.352 NARC500 227913 1011757 307 150 -55 135 56 57 1 1.74 NARC500 227878 1011792 307 171 -55 135 106 108 2 0.78 NARC501 227878 1011901 308 140 -55 135 124 127 3 0.462 NARC504 227883 1011901 308 145 -55 135 135 124 127 3 0.462 NARC505 227847 1011937 307 143 -55 135 135 124 127 3 0.462 NARC506 227921 1011948 310 140 -55 135 135 126 101 12 0.552 NARC506 227921 1011948 310 140 -55 135 135 126 101 12 0.552 NARC506 227921 1011948 310 140 -55 135 161 171 120 9 0.98 NARC506 227921 1011948 310 140 -55 135 161 171 120 9 0.98 NARC506 227921 1011948 310 140 -55 135 161 171 120 9 0.98 NARC506 227921 1011948 310 140 -55 135 161 171 120 9 0.98 NARC506 227921 1011948 310 140 -55 135 161 171 120 0 0.98 NARC506 227921 1011948 310 140 -55 135 161 171 171 171 171 171 171 171 171 171	NARC487	227475	1011344	313	130	-55	135				
NARC492 227512 1011308 313 100 -55 135 70 76 6 0.51² 87 90 3 0.84 NARC493 227764 1011059 299 162 -55 135 15 16 1 1.13 NARC494 227702 1011121 301 127 -55 135 69 91 22 0.57² 129 4 1.29 NARC498 227584 1011241 308 102 -55 135 73 78 5 0.56 NARC499 227666 1011158 302 153 -55 135 99 106 7 0.35² 1.32 1.32 1.32 1.32 1.32 1.32 1.32 1.32	NADCASS	227546	1011275	212	120		125	+			
NARC492 227512 1011308 313 100 -55 135 87 90 3 0.84 NARC493 227764 1011059 299 162 -55 135 15 16 1 1.13 NARC494 227702 1011121 301 127 -55 135 69 91 22 0.57² INARC498 227584 1011241 308 102 -55 135 73 78 5 0.56 NARC499 227666 1011158 302 153 -55 135 99 106 7 0.35² NARC499 227666 1011158 302 153 -55 135 99 106 7 0.35² NARC500 227913 1011757 307 150 -55 135 99 106 7 0.35² NARC501 227878 1011792 307 171 -55 135 136 66 3 0.79 NARC503 227878 101190 306 140 -55 135 124 127 3 0.46² NARC504 227883 1011901 308 145 -55 135 124 127 3 0.46² NARC505 227847 1011937 307 143 -55 135 135 124 127 3 0.46² NARC506 227921 1011948 310 140 -55 135 135 37 2 1.08 NARC506 227921 1011948 310 140 -55 135 135 124 127 3 0.93 NARC506 227921 1011948 310 140 -55 135 135 37 2 1.08 NARC506 227921 1011948 310 140 -55 135 16c 37 37 40 3 0.93 NARC506 227921 1011948 310 140 -55 135 16c 37 37 40 3 0.93 NARC506 227921 1011948 310 140 -55 135 16c 37 37 40 3 0.93 NARC506 227921 1011948 310 140 -55 135 16c 37 37 40 3 0.93 NARC506 227921 1011948 310 140 -55 135 16c 37 37 40 3 0.93 NARC506 227921 1011948 310 140 -55 135 16c 37 37 40 3 0.93 NARC506 227921 1011948 310 140 -55 135 16c 37 37 40 3 0.93 NARC506 227921 1011948 310 140 -55 135 16c 37 37 40 3 0.93	IVARC488	22/546	10112/5	313	120	-33	133				
NARC493 227764 1011059 299 162 -55 135 15 16 1 1.13 NARC494 227702 1011121 301 127 -55 135 69 91 22 0.57² NARC498 227584 1011241 308 102 -55 135 73 78 5 0.56 NARC499 227666 1011158 302 153 -55 135 99 106 7 0.35² NARC500 227913 1011757 307 150 -55 135 29 106 7 0.35² NARC501 227878 1011792 307 171 -55 135 136 66 3 0.79 NARC503 227798 1011930 306 140 -55 135 124 127 3 0.46² NARC504 227883 1011901 308 145 -55 135 135 124 127 3 0.46² NARC505 227847 1011937 307 143 -55 135 135 136 37 2 1.08 NARC506 227921 1011948 310 140 -55 135 135 136 37 2 1.08 NARC506 227921 1011948 310 140 -55 135 135 136 37 2 1.08 NARC506 227921 1011948 310 140 -55 135 135 136 37 2 1.08 NARC506 227921 1011948 310 140 -55 135 135 136 37 2 1.08 NARC506 227921 1011948 310 140 -55 135 135 136 37 2 1.08 NARC506 227921 1011948 310 140 -55 135 135 136 37 2 1.08 NARC506 227921 1011948 310 140 -55 135 135 136 37 2 1.08 NARC506 227921 1011948 310 140 -55 135 135 136 101 12 0.55² NARC506 227921 1011948 310 140 -55 135 135 136 101 12 0.55² NARC506 227921 1011948 310 140 -55 135 135 135 135 135 135 135 135 135 1	NARC492	227512	1011308	313	100	-55	135				
NARC493 227764 1011059 299 162 -55 135 125 129 4 1.29 NARC494 227702 1011121 301 127 -55 135 69 91 22 0.57² NARC498 227584 1011241 308 102 -55 135 73 78 5 0.56 NARC499 227666 1011158 302 153 -55 135 99 106 7 0.35² NARC500 227913 1011757 307 150 -55 135 99 106 7 0.35² NARC501 22788 1011792 307 171 -55 135 109 110 1 1.39 NARC503 227788 1011901 308 145 -55 135 124 127 3 0.46² NARC504 227883 1011901 308 145 -55 135 135 124 127 3 0.46² NARC505 227847 1011937 307 143 -55 135 135 135 124 127 3 0.46² NARC506 227921 1011948 310 140 -55 135 135 135 156 3 0.62 NARC506 227921 1011948 310 140 -55 135 135 135 124 127 3 0.93 NARC506 227921 1011948 310 140 -55 135 135 135 124 127 3 0.93 NARC506 227921 1011948 310 140 -55 135 135 135 124 127 3 0.93 NARC506 227921 1011948 310 140 -55 135 135 135 124 127 3 0.93 NARC506 227921 1011948 310 140 -55 135 135 135 124 127 3 0.93 NARC506 227921 1011948 310 140 -55 135 135 135 124 127 3 0.93 NARC506 227921 1011948 310 140 -55 135 135 135 124 127 3 0.93 NARC506 227921 1011948 310 140 -55 135 135 135 135 135 135 135 135 135 1											
NARC494 227702 1011121 301 127 -55 135 69 91 22 0.57² 124 125 1 1.13 NARC498 227584 1011241 308 102 -55 135 73 78 5 0.56 NARC499 227666 1011158 302 153 -55 135 99 106 7 0.35² NARC500 227913 1011757 307 150 -55 135 99 106 7 0.35² NARC501 227878 1011792 307 171 -55 135 106 108 2 0.78 NARC503 227798 1011930 306 140 -55 135 124 127 3 0.46² NARC504 227883 1011901 308 145 -55 135 135 124 127 3 0.46² NARC505 227847 1011937 307 143 -55 135 135 124 127 3 0.46² NARC506 227921 1011948 310 140 -55 135 135 126 127 120 9 0.98 NARC506 227921 1011948 310 140 -55 135 135 126 127 120 9 0.98 NARC506 227921 1011948 310 140 -55 135 135 126 127 120 9 0.98 NARC506 227921 1011948 310 140 -55 135 135 126 127 120 9 0.98 NARC506 227921 1011948 310 140 -55 135 135 126 127 120 9 0.98 NARC506 227921 1011948 310 140 -55 135 135 126 127 120 9 0.98 NARC506 227921 1011948 310 140 -55 135 135 126 127 120 9 0.98 NARC506 227921 1011948 310 140 -55 135 135 126 127 120 9 0.98 NARC506 227921 1011948 310 140 -55 135 135 126 127 120 9 0.98 NARC506 227921 1011948 310 140 -55 135 135 126 127 120 120 0.55² NARC506 127921 1011948 310 140 -55 135 135 126 127 120 0.55² NARC506 127921 1011948 310 140 -55 135 135 126 127 120 0.55² NARC506 127921 1011948 310 140 -55 135 135 120 120 0.55² NARC506 127921 1011948 310 140 -55 135 135 120 0.55² NARC506 127921 1011948 310 140 -55 135 135 120 0.55² NARC506 127921 1011948 310 140 -55 135 135 135 120 0.55² NARC506 127921 1011948 310 140 -55 135 135 135 120 0.55²	NARC493	227764	1011059	299	162	-55	135				
NARC500 227913 1011757 307 150 -55 135 73 78 5 0.56 NARC499 227666 1011158 302 153 -55 135 99 106 7 0.352			1011101	224	107		105				
NARC500 NARC500 NARC500 NARC500 NARC500 NARC501 NARC503 NARC503 NARC504 NARC504 NARC505 NARC505 NARC506 NARC507 NARC508 NARC508 NARC508 NARC509 NAR	NARC494	227702	1011121	301	127	-55	135	124	125	1	1.13
NARC500 227913 1011757 307 150 -55 135 29 31 2 1.32 49 52 3 1.39 56 57 1 1.74 63 66 3 0.79 84 93 9 0.73 109 110 1 1.39 NARC501 227878 1011792 307 171 -55 135 136 106 108 2 0.78 114 116 2 0.78 114 116 2 0.78 114 116 2 0.78 111 110 111 120 9 0.98 123 124 127 3 0.46² 41 42 1 1.07 90 125 35 0.58² 1111 120 9 0.98 123 125 1.45 NARC505 227847 1011937 307 143 -55 135 135 37 2 1.08 53 56 3 0.62 37 40 3 0.93 89 101 12 0.55² 110cl 111 120 9 0.98 123 125 1.08 53 56 3 0.62 100 110 111 120 9 0.98 123 125 126 127 128 129 128 129 131 1011948 1011948 1011948 1011948 1011948 101 110 110 110 1	NARC498	227584	1011241	308	102	-55	135	73	78	5	0.56
NARC500 227913 1011757 307 150 -55 135 49 52 3 1.39 56 57 1 1.74 63 66 3 0.79 84 93 9 0.73 109 110 1 1.39 109 110 1 1.39 109 110 1 1.33 109 110 1 1.33 109 110 1 1.33 106 108 2 0.78 114 116 2 2.54 NARC503 227798 1011901 308 145 -55 135 135 106 108 2 0.78 114 116 2 2.54 107 90 125 35 0.58² 106 NARC505 227847 1011937 307 143 -55 135 135 35 37 2 1.08 136 NARC506 227921 1011948 310 140 -55 135 135 36 37 2 1.08 53 56 3 0.62 37 40 3 0.93 89 101 12 0.55² 110 110 111 1 1 1 1 1 1 1 1	NARC499	227666	1011158	302	153	-55	135	99	106	7	0.35 ²
NARC500 227913 1011757 307 150 -55 135		227913	1011757	307	150	-55	135	29	31	2	1.32
NARC500 227913 1011757 307 150 -55 135 63 66 3 0.79 84 93 9 0.73 109 110 1 1.39 109 110 1 1.39 109 110 1 1.39 109 110 1 1.39 109 110 1 1.39 109 110 1 1.39 109 110 1 1.39 109 110 1 1.39 109 110 1 1.39 109 110 1 1.39 109 110 1 1.39 109 110 1 1.39 109 110 1 1.39 109 110 1 1.39 109 110 1 1.39 109 110 1 1.39 109 110 110 1.39 109 110 110 1 1.39 109 110 110 1 1.39 109 110 110 1 1.39 109 110 1 1.39 109 110 110 1 1.39 109 110 110 1 1.39 109 110 110 1 1.39 109 110 110 1 110 1 110 1 1 1 1 1 1 1								49	52	3	1.39
NARC501 227878 1011792 307 171 -55 135 106 108 2 0.78 NARC503 227798 1011930 306 140 -55 135 124 127 3 0.46² NARC504 227883 1011901 308 145 -55 135 135 124 127 3 0.46² NARC505 227847 1011937 307 143 -55 135 35 37 2 1.08 NARC506 227921 1011948 310 140 -55 135 135 136 37 40 3 0.93 NARC506 227921 1011948 310 140 -55 135 135 136 136 37 40 3 0.93 NARC506 227921 1011948 310 140 -55 135 135 136 136 37 40 3 0.93 NARC506 227921 1011948 310 140 -55 135 135 136 136 37 40 3 0.93 NARC506 227921 1011948 310 140 -55 135 135 136 136 37 40 3 0.93 NARC506 227921 1011948 310 140 -55 135 135 136 136 37 40 3 0.93 NARC506 227921 1011948 310 140 -55 135 135 136 136 136 136 136 136 136 136 136 136	NADCEOO							56	57	1	1.74
NARC501 227878 1011792 307 171 -55 135 106 108 2 0.78 NARC503 227798 1011930 306 140 -55 135 124 127 3 0.46² NARC504 227883 1011901 308 145 -55 135 124 127 3 0.46² NARC505 227847 1011937 307 143 -55 135 124 127 3 0.46² NARC506 227921 1011948 310 140 -55 135 37 2 1.08 NARC506 227921 1011948 310 140 -55 135 135 124 127 3 0.46² 111	NAKC500							63	66	3	0.79
NARC501 227878 1011792 307 171 -55 135 106 108 2 0.78 NARC503 227798 1011930 306 140 -55 135 124 127 3 0.46² NARC504 227883 1011901 308 145 -55 135 124 127 3 0.46² NARC505 227847 1011937 307 143 -55 135 124 125 2 1.45 NARC506 227921 1011948 310 140 -55 135 135 126 37 40 3 0.93 NARC506 227921 1011948 310 140 -55 135 135 135 135 135 135 135 135 135 1								84	93	9	0.73
NARC501 227878 1011792 307 171 -55 135 106 108 2 0.78 NARC503 227798 1011930 306 140 -55 135 124 127 3 0.46² NARC504 227883 1011901 308 145 -55 135 124 127 3 0.46² NARC505 227847 1011937 307 143 -55 135 124 120 9 0.98 NARC506 227921 1011948 310 140 -55 135 135 124 127 3 0.46² NARC506 227921 1011948 310 140 -55 135 135 124 127 3 0.46² NARC506 227921 1011948 310 140 -55 135 135 124 127 3 0.46² NARC506 227921 1011948 310 140 -55 135 135 124 127 3 0.46² NARC506 227921 1011948 310 140 -55 135 135 124 127 3 0.46² NARC506 227921 1011948 310 140 -55 135 135 124 127 3 0.46² NARC506 227921 1011948 310 140 -55 135 135 124 127 3 0.46² NARC506 127921 1011948 310 140 -55 135 135 135 124 127 3 0.46² NARC506 127921 1011948 310 140 -55 135 135 135 124 127 3 0.46² NARC506 127921 1011948 310 140 -55 135 135 135 106 108 108 120 120 120 120 120 120 120 120 120 120								109	110	1	1.39
NARC503 227798 1011930 306 140 -55 135 124 127 3 0.46 ² NARC504 227883 1011901 308 145 -55 135 135 124 127 3 0.46 ² NARC505 227847 1011937 307 143 -55 135 135 124 127 3 0.46 ² NARC506 227921 1011948 310 140 -55 135 135 124 127 3 0.46 ² NARC506 227921 1011948 310 140 -55 135 135 124 127 3 0.46 ² NARC506 227921 1011948 310 140 -55 135 135 135 135 135 137 2 1.08 NARC506 227921 1011948 310 140 -55 135 135 135 135 135 135 135 135 135 1								42	43	1	1.33
NARC503 227798 1011930 306 140 -55 135 124 127 3 0.46 ² NARC504 227883 1011901 308 145 -55 135 135 124 127 3 0.46 ² NARC505 227847 1011937 307 143 -55 135 135 124 127 3 0.46 ² NARC506 227921 1011948 310 140 -55 135 135 124 127 3 0.46 ² Half 42 1 1.07 90 125 35 0.58 ² Include 111 120 9 0.98 123 125 2 1.45 123 125 2 1.45 123 125 2 1.45 124 127 120 120 120 120 120 120 120 120 120 120	NARC501	227878	1011792	307	171	-55	135	106	108	2	0.78
NARC504 227883 1011901 308 145 -55 135								114	116	2	2.54
NARC504 227883 1011901 308 145 -55 135 90 125 35 0.58 ² NARC505 227847 1011937 307 143 -55 135 35 37 2 1.08 NARC506 227921 1011948 310 140 -55 135 135 1011948 310 140 -55 135 135 1011948 310 140 -55 135 135 135 135 135 135 135 135 135 1	NARC503	227798	1011930	306	140	-55	135	124	127	3	0.46^{2}
NARC504 227883 1011901 308 145 -55 135 Incl 111 120 9 0.98 123 125 2 1.45 NARC505 227847 1011937 307 143 -55 135 35 37 2 1.08 100								41	42	1	1.07
NARC506 227921 1011948 310 140 -55 135 111 120 9 0.98 123 125 2 1.45 1.08 123 125 2 1.08 125 125 12 1.08 125 125 12 1.08 125 125 125 125 125 125 125 125 125 125				308	145	-55	135	90	125	35	0.58 ²
NARC505 227847 1011937 307 143 -55 135 125 2 1.45 NARC506 227921 1011948 310 140 -55 135 135 125 2 1.08 123	NARC504	227883	1011901							_	
NARC505 227847 1011937 307 143 -55 135 35 37 2 1.08 NARC506 227921 1011948 310 140 -55 135 35 37 2 1.08 NARC506 227921 1011948 310 140 -55 135 135 135 160 120 1											
NARC505 227847 1011937 307 143 -55 135 53 56 3 0.62 NARC506 227921 1011948 310 140 -55 135											
NARC506 227921 1011948 310 140 -55 135 56 3 0.62 37 40 3 0.93 89 101 12 0.55 ² Incl 98 99 1 2.34 110 111 1 5.60	NARC505	227847	1011937	307	143	-55	135				
NARC506 227921 1011948 310 140 -55 135 89 101 12 0.55 ² Incl 98 99 1 2.34 110 111 1 5.60											
NARC506 227921 1011948 310 140 -55 135 Incl 98 99 1 2.34 110 111 1 5.60											
98 99 1 2.34 110 111 1 5.60	NARCEOS	ARC506 227921 1011948 310 140 -55	1/10	C C	125		101	12	0.55		
110 111 1 5.60	IVANCOUO		-33	133		99	1	2 3/1			
NUNCON	NARC507	227789	1010920	296	136	-55	135	5	7	2	1.73



Hole No.	East	North	RL	Length	Dip	Az	From	То	Width	Au
	(WGS84)	(WGS84)	(m)	(m)	p	(true)	(m)	(m)	(m)	(g/t)
							26	30	4	1.70
							40	54	14	0.69
							62	91	29	1.44 ¹
							Incl			
							68	73	5	3.16
							129	136	7	0.65 ²
							11	17	6	1.28
							21	24	3	0.81
						31	34	3	0.96	
NADCEOS	RC508 227803 1010937 2	1010027	7 206	455		425	41	43	2	1.73
NARCSUS		296 15	155	-55	135	50	53	3	1.46	
							65	68	3	1.45
					86	87	1	1.97		
							119	129	10	2.13
NARGEGO	227720	4040050	206	447		425	45	47	2	1.05
NARC509	227729	1010953	296	117	-55	135	59	61	2	0.95
							13	16	3	0.39
NARC510	227697	1010916	296	170	-55	135	165	170	5	0.53
								Ended in m	ineralisat	ion
							32	38	6	0.55
NARC511	227887	1011335	309	87	-55	135	45	46	1	1.58
							58	61	3	1.03
NARC512	227858	1011364	308	100	-55	135	36	40	4	1.14

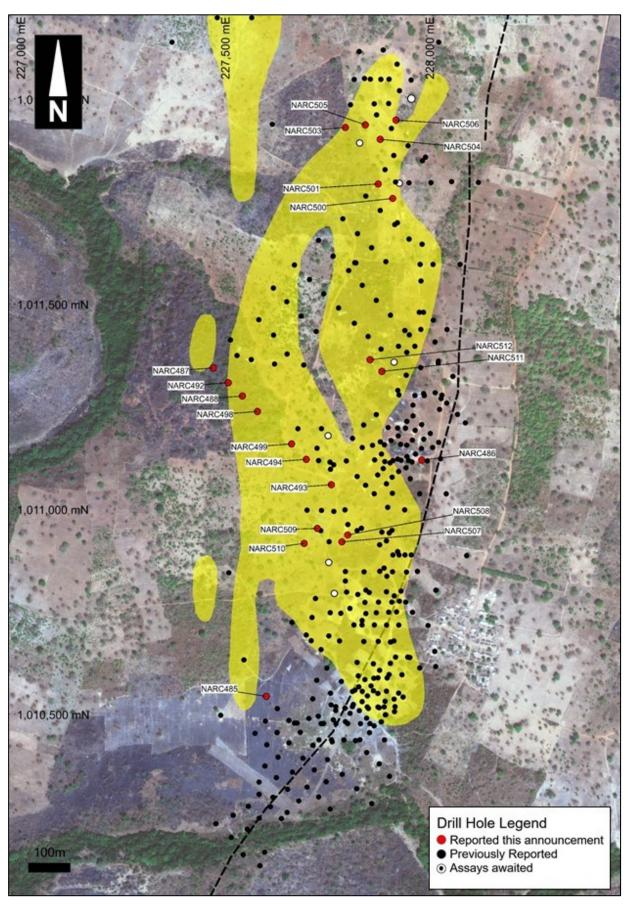
¹3m of internal waste

Results are reported with a 0.5g/t cut-off grade with 2m internal waste unless noted otherwise. Intercepts of 1m at less than 1g/t Au are not considered significant and are not reported. Areas shaded in blue represent assays between 5 to 10 gram/metres (length x Au grade), and areas shaded in yellow represent assays over 10 gram/metres and are considered highly significant.

²0.25g/t Au cut-off



Appendix 2 -Location map for drill holes reported in current announcement







Appendix 3 - JORC 2012 Table 1 Reporting

Section 1 - Sampling techniques and Data

Criteria	JORC Code explanation	Commentary		
Sampling techniques	Nature and quality of sampling (eg cut channels, random chips, or specific specialised industry standard measurement tools appropriate to the minerals under investigation, such as down hole gamma sondes, or handheld XRF instruments, etc). These examples should not be taken as limiting the broad meaning of sampling.	This report relates to results for reverse circulation (RC) and diamond drilling (DD) on the Napié Permit. Drilling on the Napié Permit is at an early stage. The focus of this program was on exploration drilling to test the lateral and strike continuity in areas of previously reported gold intercepts at the Tchaga Prospect and to test new conceptual targets outside of the main area. Sampling was undertaken along the entire length of RC drill holes. Each 1m RC drill hole interval was collected in a plastic sample bag. A sub-sample was collected using a riffle splitter to obtain a 3-6kg sample for laboratory analysis. DD holes were cut and sampled at nominal 1m lengths, except where lengths were altered to match geological boundaries.		
	Include reference to measures taken to ensure sample representivity and the appropriate calibration of any measurement tools or systems used.			
		Sampling was undertaken along the entire length of DD drill holes.		
	Aspects of the determination of mineralisation that are Material to the Public Report. In cases where 'industry standard' work has been done this would be relatively simple (eg 'reverse circulation	RC samples were submitted for lab analysis as 1m intervals. The samples submitted to the lab consisted of a circa 3-6kg riffle split of the 1m interval.		
	drilling was used to obtain 1 m samples from which 3 kg was pulverised to produce a 30 g charge for fire assay'). In other cases,	Diamond core was cut in half to provide circa 2 to 4kg samples for submission to the laboratory.		
	more explanation may be required, such as where there is coarse gold that has inherent sampling problems. Unusual commodities or mineralisation types (eg submarine nodules) may warrant disclosure of detailed information.	Samples were submitted to Bureau Veritas Minerals in Abidjan for sample preparation during which the field sample was dried, the entire sample crushed to 70% passing 2mm, with a 1.5kg split by riffle splitter pulverized to 85% passing 75 microns in a ring and puck pulveriser. From this, a 200g subsample was collected and assayed for gold by 50g fire assay with AAS finish.		
Drilling techniques	Drill type (eg core, reverse circulation, open-hole hammer, rotary air blast, auger, Bangka, sonic, etc) and details (eg core diameter, triple or standard tube, depth of diamond tails, face-sampling bit or other type, whether core is oriented and if so, by what method,	RC drilling was carried out using a 5 $^{3}/_{8}$ -inch face sampling hammer using an Austex900 multipurpose drill rig. The same drill rig was used to recover HQ size core. Core was oriented using a Reflex Ace tool.		
Drill sample	etc). Method of recording and assessing core and chip sample	RC recoveries were determined by weighing each drill metre bag.		
recovery	recoveries and results assessed.	DD recoveries were measured by comparing the length of core relative to the length drilled.		
	Measures taken to maximise sample recovery and ensure representative nature of the samples.	The drill metre intervals collected were weighed to ensure consistency of sample size and monitor sample recoveries. DD drilling used triple tube technique to maximize recovery in poorly consolidated ground. Recoveries were measured at the drill rig at the time of drilling and monitored by the rig geologist.		
	Whether a relationship exists between sample recovery and grade and whether sample bias may have occurred due to preferential loss/gain of fine/coarse material.	No relationship has been observed between sample recovery and grade.		
Logging	Whether core and chip samples have been geologically and geotechnically logged to a level of detail to support appropriate Mineral Resource estimation, mining studies and metallurgical studies.	Geological logging was carried out on all RC chips and drill core by Mako Gold geologists. This included lithology, alteration, intensity of oxidation, intensity of foliation, sulphide percentages and vein percentages.		
	Whether logging is qualitative or quantitative in nature. Core (or costean, channel, etc) photography.	A standard lithological and alteration legend is used to produce consistent qualitative logs. This legend includes descriptions, and a visual legend with representative photos for comparison purposes. Sulphide and vein content (expressed as %) are quantitative in nature. Intensities are qualitative in nature.		
		A sample of RC chips are washed and retained in chip trays marked with hole number and down hole interval. All RC chip trays are photographed. Structural measurements from core are quantitative in nature.		
		The half-core not sent to the laboratory remains in core trays marked with the hole number and metre marks indicating length drilled. All DD core is photographed as whole core and again as half core.		
	The total length and percentage of the relevant intersections logged.	All drill holes are logged in full.		





Criteria	JORC Code explanation	Commentary		
Sub-sampling techniques and sample	If core, whether cut or sawn and whether quarter, half or all core taken.	Not applicable to RC drilling. Core is sawn into half core and the right side (looking down the hole) was sent to the laboratory. Duplicate samples are taken by sawing half core into quarter core.		
preparation	If non-core, whether riffled, tube sampled, rotary split, etc and whether sampled wet or dry.	RC samples are riffle split in the field to a notional 3-6kg sample per metre drilled, with the splitting method (single tier or 3-tier) based on the original sample weight. Splitting method is recorded for each sample. The use of a booster and auxiliary compressor provide dry samples for depths below the water table.		
	For all sample types, the nature, quality and appropriateness of the sample preparation technique.	A riffle splitter is used for RC samples to provide representative sub-samples. A core saw is used to cut DD samples in half, as per industry standards. Industry standard sample preparation is conducted under controlled conditions within the laboratory and is considered appropriate for the sample types.		
	Quality control procedures adopted for all sub-sampling stages to maximise representivity of samples.	OAQC samples, consisting of a minimum of 2 blanks, 1 duplicate and 1 standard, were submitted with each drill hole. Regular reviews of the sampling were carried out by the supervising geologist to ensure all procedures were followed and best industry practice carried out. Sample sizes and preparation techniques are considered appropriate.		
	Measures taken to ensure that the sampling is representative of the in-situ material collected, including for instance results for field duplicate/second-half sampling.	Duplicate sampling results are reviewed regularly. RC chips and DD core are inspected in areas with reported gold assay results to visually ascertain that results are consistent with the style of mineralisation expected.		
	Whether sample sizes are appropriate to the grain size of the material being sampled.	The sample sizes are considered to be appropriate for the nature of mineralisation within the project area.		
Quality of assay data and laboratory tests	The nature, quality and appropriateness of the assaying and laboratory procedures used and whether the technique is considered partial or total.	Samples were assayed at Bureau Veritas Minerals in Abidjan using 50g fire assay for gold which is considered appropriate for this style of mineralisation. Fire assay is considered total assay for gold.		
	For geophysical tools, spectrometers, handheld XRF instruments, etc, the parameters used in determining the analysis including instrument make and model, reading times, calibrations factors applied and their derivation, etc.	No geophysical tools have been used to determine assay results for any elements.		
	Nature of quality control procedures adopted (eg standards, blanks, duplicates, external laboratory checks) and whether acceptable levels of accuracy (i.e. lack of bias) and precision have been established.	Monitoring of results of duplicates, blanks and standards is conducted regularly. Internal laboratory QAQC checks are reported and reviewed regularly by Mako's Database Geologist.		
Verification of sampling and assaying	The verification of significant intersections by either independent or alternative Company personnel.	Significant intersections are routinely monitored through review of drill chip and core photographs and by site visits by the General Manager Exploration.		
	The use of twinned holes.	No twinning of holes was undertaken in this program which is at an early stage of exploration.		
	Documentation of primary data, data entry procedures, data verification, data storage (physical and electronic) protocols.	Primary data is collected on field sheets and then compiled on standard Excel templates for validation and data management. The database is maintained in Microsoft Access.		
	Discuss any adjustment to assay data.	All samples returning assay values below detection limit are assigned a value of 0.005g/t Au (half of the lower detection limit). No other adjustments have been applied to assay data.		
Location of data points	Accuracy and quality of surveys used to locate drill holes (collar and down-hole surveys), trenches, mine workings and other locations used in Mineral Resource estimation.	Drill hole collar locations are initially set out (and reported) using a hand-held GPS with a location error of +/- 5m. Collar positions are subsequently located using a hand-held GPS set to average for a minimum of 5 minutes. Elevations are extracted from digital terrain model data as handheld GPS elevations are inconsistent. Down hole surveys are routinely commenced from 6m down hole depth and additional readings taken at approximately 30m intervals thereafter.		
	Specification of the grid system used.	The grid system used is WGS84. A northern hemisphere zone is applied that is applicable to the location of individual project areas.		
	Quality and adequacy of topographic control.	A detailed topographic survey of the project area has not been conducted.		
Data spacing and distribution	Data spacing for reporting of Exploration Results.	Drill holes are irregularly located, as they are based on wide- spaced exploration targets. A limited number of drill holes are drilled along sections spaced 20m to 50m apart at the Tchaga Prospect.		





Criteria	JORC Code explanation	Commentary
	Whether the data spacing, and distribution is sufficient to establish the degree of geological and grade continuity appropriate for the Mineral Resource and Ore Reserve estimation procedure(s) and classifications applied.	Drilling reported is at an early stage of exploration and has not been used to estimate any mineral resource or reserve.
	Whether sample compositing has been applied.	No sample compositing was done.
Orientation of data in relation to geological structure	Whether the orientation of sampling achieves unbiased sampling of possible structures and the extent to which this is known, considering the deposit type.	Exploration is at an early stage and, as such, knowledge on exact location of mineralisation and its relation to lithological and structural boundaries is not accurately known. However, the current hole orientation is considered appropriate for the program to reasonably assess the prospectivity of known structures interpreted from surface and other data sources.
	If the relationship between the drilling orientation and the orientation of key mineralised structures is considered to have introduced a sampling bias, this should be assessed and reported if material.	No orientation-based sampling bias has been identified in the data to date.
Sample security	The measures taken to ensure sample security.	Samples are stored securely on the project site under supervision of security guards and/or Company personnel. Company personnel maintain chain of custody of the samples prior to collection from site by laboratory personnel. Documentation is prepared to record handover of samples to laboratory personnel.
Audits or reviews	The results of any audits or reviews of sampling techniques and data.	A cursory review of the sampling techniques and data, appropriate to this early stage of exploration, was previously conducted. As a result of the review, sample size was increased from a nominal 2kg to 5kg. No change was made to DD sample size.

Section 2 - Reporting of Exploration Results

Criteria	JORC Code explanation	Commentary
Mineral tenement and land tenure status	Type, reference name/number, location and ownership including agreements or material issues with third parties such as joint ventures, partnerships, overriding royalties, native title interests, historical sites, wilderness or national park and environmental settings.	The Napié Permit was granted to Occidental Gold SARL, a 100% owned, Ivorian registered, subsidiary of Perseus Mining Ltd, by decree No. 2012-1164 on 19th December 2012 and was valid for three years. The first, three-year, renewal of the permit was granted to Occidental Gold by decree No: 181 /MIM/DGMG DU on 19 December 2016. The second, three-year renewal was granted to Occidental Gold by decree No: 00018/MIM/DGMG on 21 March 2019. On 7th September 2017 Mako Gold Limited signed a Farm-In and Joint Venture Agreement with Occidental Gold SARL. The agreement gives Mako the right to earn 51% of the Napié Permit by pending US\$ 1.5M on the property within three years and the right to earn 75% by sole funding the property to completion of a Feasibility Study. Mako has achieved the 51% earn-in ahead of schedule.
	The security of the tenure held at the time of reporting along with any known impediments to obtaining a licence to operate in the area.	The tenement is in good standing and no known impediments exist.
Exploration done by other parties	Acknowledgment and appraisal of exploration by other parties.	Previous exploration was conducted by Occidental Gold (the permit owner) and consisted of surface geochemical sampling, auger sampling, an airborne geophysical survey and interpretation, RAB drilling and limited RC drilling (2 holes). Refer to Section 4.6 and Annexure A of Mako Gold's Prospectus lodged on the ASX on 13 April 2018 for details on previous exploration.
Geology	Deposit type, geological setting and style of mineralisation.	The Napié Permit is located within the Lower Proterozoic Birimian Daloa greenstone belt. The style of mineralisation sought is structurally controlled orogenic gold, within an interpreted shear zone related to a regional-scale fault and secondary splays.





Criteria	JORC Code explanation	Commentary
Drill hole Information	A summary of all information material to the understanding of the exploration results including a tabulation of the following information for all Material drill holes: o easting and northing of the drill hole collar o elevation or RL (Reduced Level – elevation above sea level in metres) of the drill hole collar o dip and azimuth of the hole o down hole length and interception depth hole length.	Drill collars are shown in the figures within the report and in Appendix 2. Significant intervals have been reported in the body of the report. A summary of drill information is contained in Appendix 1 of this report.
Data aggregation methods	In reporting Exploration Results, weighting averaging techniques, maximum and/or minimum grade truncations (eg cutting of high grades) and cut-off grades are usually Material and should be stated.	A nominal 0.5g/t Au lower cut-off has been applied incorporating up to 2m of internal dilution below the reporting cut-off grade. Intercepts of 1m less than 1g/t Au are not considered significant and have not been reported. All reported assays have been length weighted. No density weighting or high-grade cuts have been applied.
	Where aggregate intercepts incorporate short lengths of high- grade results and longer lengths of low-grade results, the procedure used for such aggregation should be stated and some typical examples of such aggregations should be shown in detail. The assumptions used for any reporting of metal equivalent values	High grade gold intervals internal to broader zones of mineralisation are reported as included intervals. No metal equivalent values have been used for reporting
	should be clearly stated.	exploration results.
Relationship between	These relationships are particularly important in the reporting of Exploration Results.	Intersection lengths are reported as down hole lengths (the distance from the surface to the end of the hole, as measured
mineralisation widths and intercept lengths	If the geometry of the mineralisation with respect to the drill hole angle is known, its nature should be reported. If it is not known and only the down hole lengths are reported, there should be a clear statement to this effect (eg 'down hole	along the drill trace). True widths are uncertain at this time (although an approximation has been provided on some sections with higher drillhole density) as the orientation of mineralisation is not understood at this early stage of exploration.
Diagrams	length, true width not known'). Appropriate maps and sections (with scales) and tabulations of intercepts should be included for any significant discovery being reported. These should include, but not be limited to a plan view of drill hole collar locations and appropriate sectional views.	Refer to Figures contained within this report.
Balanced reporting	Where comprehensive reporting of all Exploration Results is not practicable, representative reporting of both low and high grades and/or widths should be practiced to avoid misleading reporting of Exploration Results.	All results are reported with the exception of intercepts of 1m less than 1g/t Au which are not considered significant and have not been reported.
Other	Other exploration data, if meaningful and material, should be	No other exploration data that is considered meaningful and
substantive	reported including (but not limited to): geological observations; geophysical survey results; geochemical survey results; bulk	material has been omitted from this report
exploration data	samples – size and method of treatment; metallurgical test results; bulk density, groundwater, geotechnical and rock characteristics; potential deleterious or contaminating substances.	
Further work	The nature and scale of planned further work (eg tests for lateral extensions or depth extensions or large-scale step-out drilling). Diagrams clearly highlighting the areas of possible extensions, including the main geological interpretations and future drilling areas, provided this information is not commercially sensitive.	RC and diamond drilling is planned along strike and at depth to follow up the results reported in this announcement. An IP survey and follow up drilling is planned at the Gogbala Prospect.

